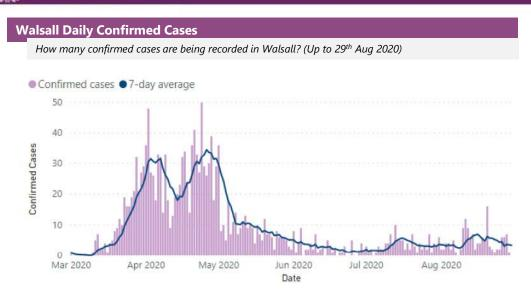
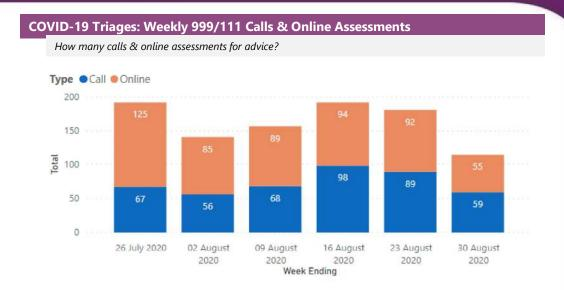
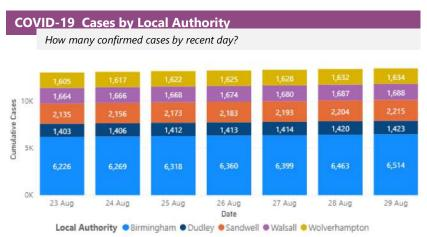
# Walsall Council Potential Symptoms & Confirmed Cases

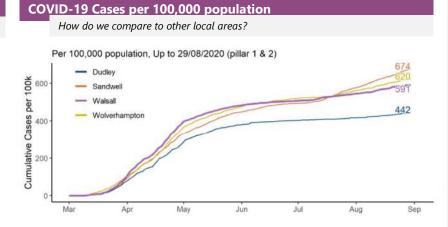








576 Per 100,000 population



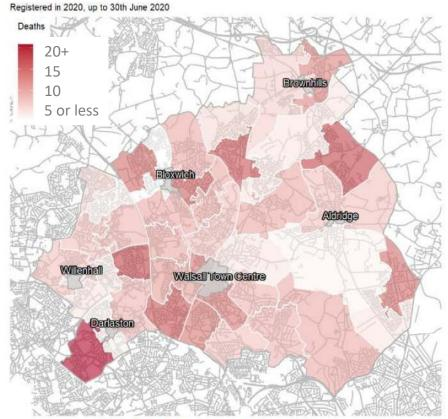
Data Sources: PHE Coronavirus Tracker, NHS Digital



Mortality data is provided by the ONS & derived from Death Certificates where COVID-19 has contributed to, or been the primary cause of death.

#### COVID-19 Registered Deaths by Neighbourhood (MSOA)

Where have COVID-19 deaths occurred?

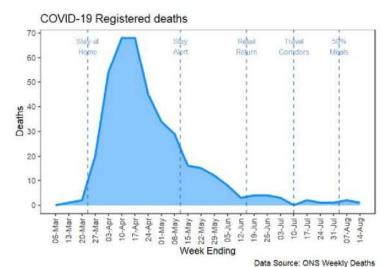


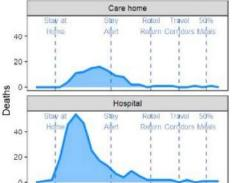
© Crown copyright and database rights 2020 Ordnance Survey 100019529

Source: ONS Weekly Deaths By Place

# Distribution of Mortality by Week

When did most COVID-19 registered deaths occur & how have they fluctuated over time?





Week Ending

Data Source: ONS Weekly Deaths

COVID-19 deaths by Place of Death

### **COVID-19 deaths**

How many COVID-19 related deaths?

393

COVID-19 Deaths Registered as of 14/08/2020

## Distribution of Mortality

When did each local area experience peak mortality?

