

# **Walsall Area Partnerships**

# Report to Walsall South Area Panel Participatory Budgeting within Area Partnerships 10, December 2013

## 1. Context

- 1.1 Through Cabinet on 22 April, 2013 and Council on 22 May 2013 seven proposals for devolution discussed in a report on "Devolution Through Area Partnerships" were approved. The agreed proposals, seek to further develop the Area Partnership model. This report further considers one of those proposals, Participatory Budgeting (PB), as it moves towards the phases of design and implementation, with respect to an opportunity to apply PB to the issue of verge parking.
- 1.2 At the Walsall South area panel meeting 03, October 2013, the proposed process and model for participatory budgeting verge parking was considered, it was agreed that the panel would receive a report to its next meeting to consider a shortlist of potentially viable verge parking schemes for public consultation.

### 2. Recommendations

- 2.1 The Area Panel meeting is recommended to note the comments from the consultation around Verge Parking in the Walsall South Area Partnership, to be provided at the meeting.
- 2.2 The Area Panel is requested to confirm the prioritised verge parking scheme to be taken forward for the necessary in-depth checks prior to implementation in early 2014.

## 3. Participatory Budgeting - Verge Parking in Walsall South Partnership

- 3.1 For financial year 2013 14, there is a borough-wide allocation of £250,000 for verge parking schemes, providing additional parking spaces. If devolved to each Area Partnership on an equal basis this provides an indicative budget of £41,600 per Area Partnership, this will include design, supervision and associated planning costs.
- 3.2 Throughout the period 18 November 03, December 2013, utilising a range of media (email, attendance at events, social media, internet etc), residents were asked to indicate their preferred schemes. The Area Partnership team, in partnership with the Engineering and Transportation Service, produced a range of documents to support the process and have undertaken engagement and consultation in each area. This provided the community with the opportunity to view and understand potential verge parking schemes prior to indicating their preference and sharing their opinions.



# **Walsall Area Partnerships**

- 3.3 Officers provided a copy of the proposed scheme and covering details explaining how to become involved in the consultation to residents in the immediate location of proposed verge parking schemes, deliveries to these addresses were made early into the consultation to enable people sufficient opportunity to participate in the process.
- 3.4 Officers provided drop in sessions for the community at the following times and locations, see table 1;

Table 1.

Date	Time	Location
28, November 2013	1400-1600	Pleck Library
05, December 2012	1400-1600	Pleck Library

- 3.5 Officers provided information packs at;
  - Addresses in the immediate location of the proposed schemes.
  - Pleck Library
  - Neighbourhood Watch Groups
- 3.6 The outcome of the consultation will be presented to the Area Panel, on the evening of the meeting. The panel are recommended prior to the close of the meeting to confirm their prioritised schemes from the list of those schemes consulted upon for officers to progress with a full viability assessment.
- 3.7 The prioritised verge parking schemes will then be subject to the necessary in-depth checks to consider issues such as ground conditions, proximity to services, (eg, gas, water, utilities), any relevant / required permissions, etc, and that the scheme is fully viable.
- 3.8 Following the prioritisation and viability checks, the finalised scheme will be confirmed and work should commence early 2014. This is subject to planning permission and land owner permission.
- 3.9 It should be noted that these pilots will run alongside a set of core services that the Council undertakes to ensure the Authority meets its obligations to local communities.
- 4. Short listed Verge Parking Schemes in Walsall South Area Partnership
- 4.1 The Area Panel is requested to note the comments provided in relation to the shortlisted schemes below, these will be provided at the start of the meeting as consultation closes immediately prior to the meeting. We are unable to provide this information as part of this information due to the voting and information gathering process which will be running until the meeting commences.



# **Walsall Area Partnerships**

4.2 Detailed at Table 2 is a list of identified verge parking schemes in the Walsall South Area Partnership;

Table 2.

Location	
Gov	wer Street
Ηοι	ugh Road (1)
Ηοι	ugh Road (2)
Prir	nley Avenue
Sla	ters Lane

- 4.3 The Area Panel can view the location of the shortlisted schemes attached at appendix 1.
- 4.4 The Area Panel is requested to agree the prioritised verge parking schemes to be presented for a full viability assessment, it is anticipated the successful scheme will be implemented in early 2014.

### Author;

Laura Terry, Partnership Officer Communities and Partnerships (01922) 653705 terryl@walsall.gov.uk

Joanna Stewart, Communications Manager - Partnerships Communications Team (01922) 658403 jo.stewart@walsall.gov.uk

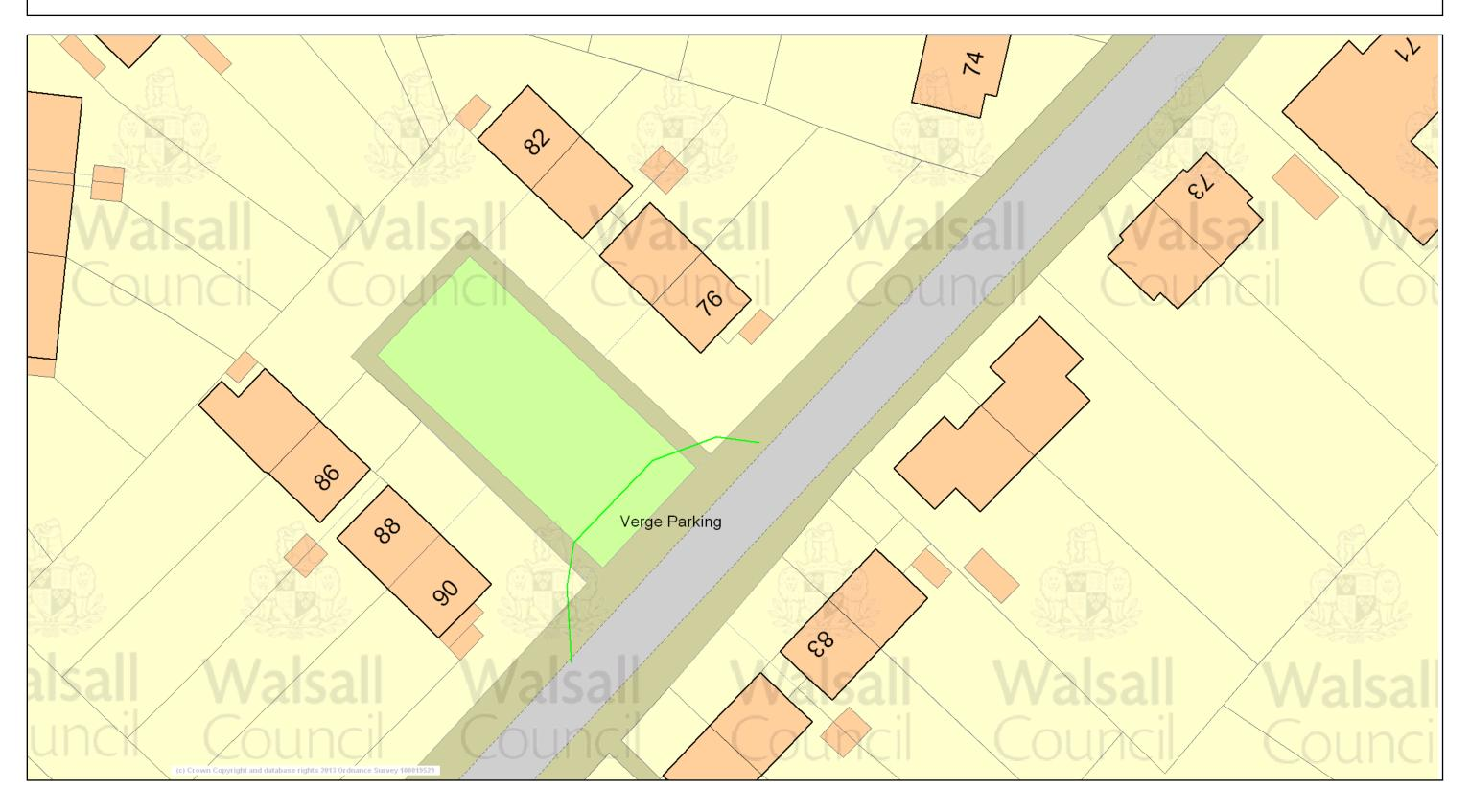




Date 10/11/2013

Centre = 399529 E 297082 N

Reproduced from the Ordnance Survey mapping with the permission of the Controller of Her Majesty's Stationery Office.
(c) Crown Copyright and database rights 2011 Ordnance Survey 100019529





Date 10/11/2013

Reproduced from the Ordnance Survey mapping with the permission of the Controller of Her Majesty's Stationery Office.
(c) Crown Copyright and database rights 2011 Ordnance Survey 100019529

Centre = 399529 E 297082 N





Date 10/11/2013

Reproduced from the Ordnance Survey mapping with the permission of the Controller of Her Majesty's Stationery Office.
(c) Crown Copyright and database rights 2011 Ordnance Survey 100019529

Centre = 399316 E 297327 N





Date 10/11/2013

Reproduced from the Ordnance Survey mapping with the permission of the Controller of Her Majesty's Stationery Office.
(c) Crown Copyright and database rights 2011 Ordnance Survey 100019529

Centre = 399316 E 297327 N

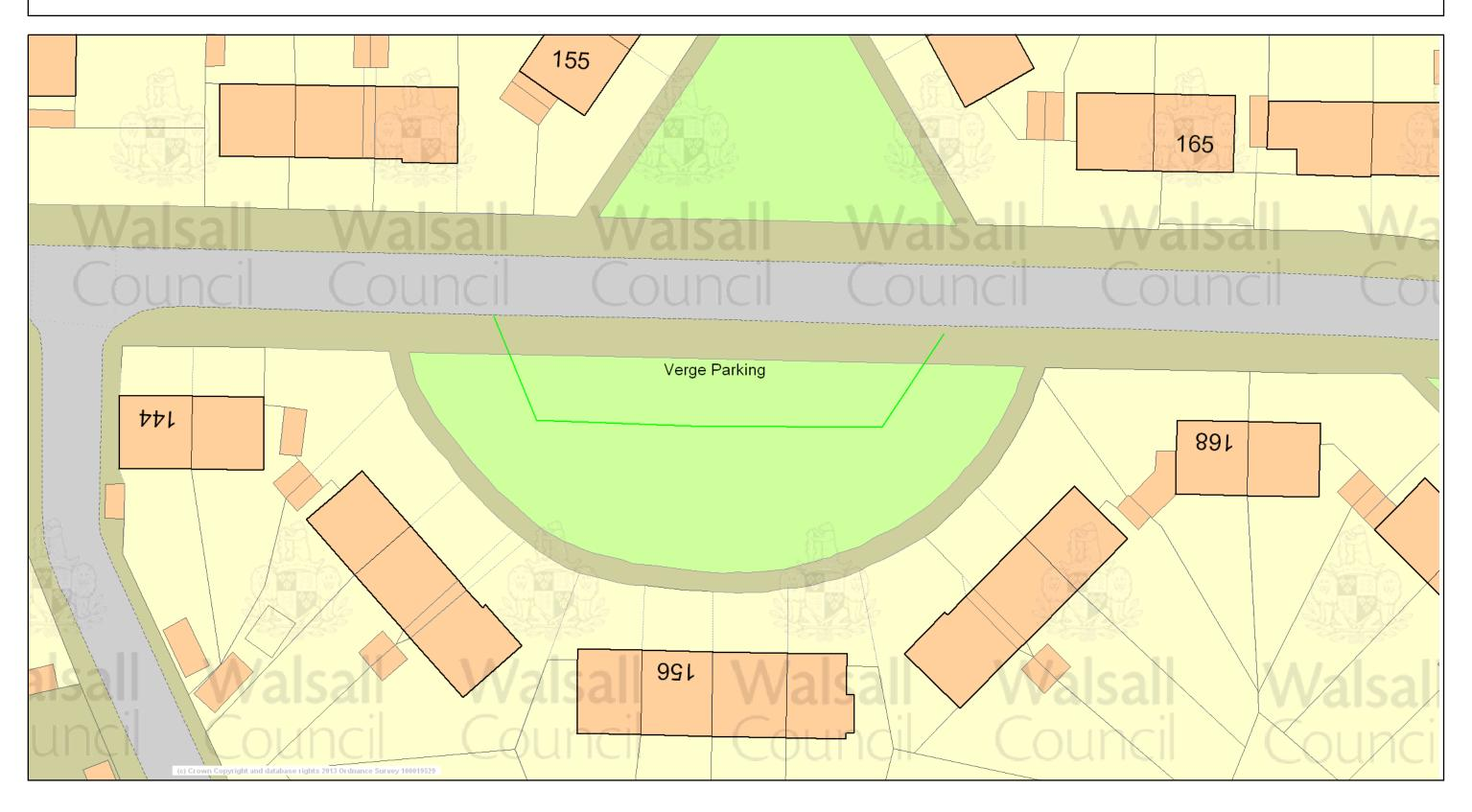




Date 10/11/2013

Reproduced from the Ordnance Survey mapping with the permission of the Controller of Her Majesty's Stationery Office.
(c) Crown Copyright and database rights 2011 Ordnance Survey 100019529

Centre = 399412 E 297431 N





Date 10/11/2013

Reproduced from the Ordnance Survey mapping with the permission of the Controller of Her Majesty's Stationery Office.
(c) Crown Copyright and database rights 2011 Ordnance Survey 100019529

Centre = 399408 E 297429 N





Date 10/11/2013

Reproduced from the Ordnance Survey mapping with the permission of the Controller of Her Majesty's Stationery Office.
(c) Crown Copyright and database rights 2011 Ordnance Survey 100019529

Centre = 399523 E 298071 N





Date 10/11/2013

Reproduced from the Ordnance Survey mapping with the permission of the Controller of Her Majesty's Stationery Office.
(c) Crown Copyright and database rights 2011 Ordnance Survey 100019529

Centre = 399523 E 298071 N

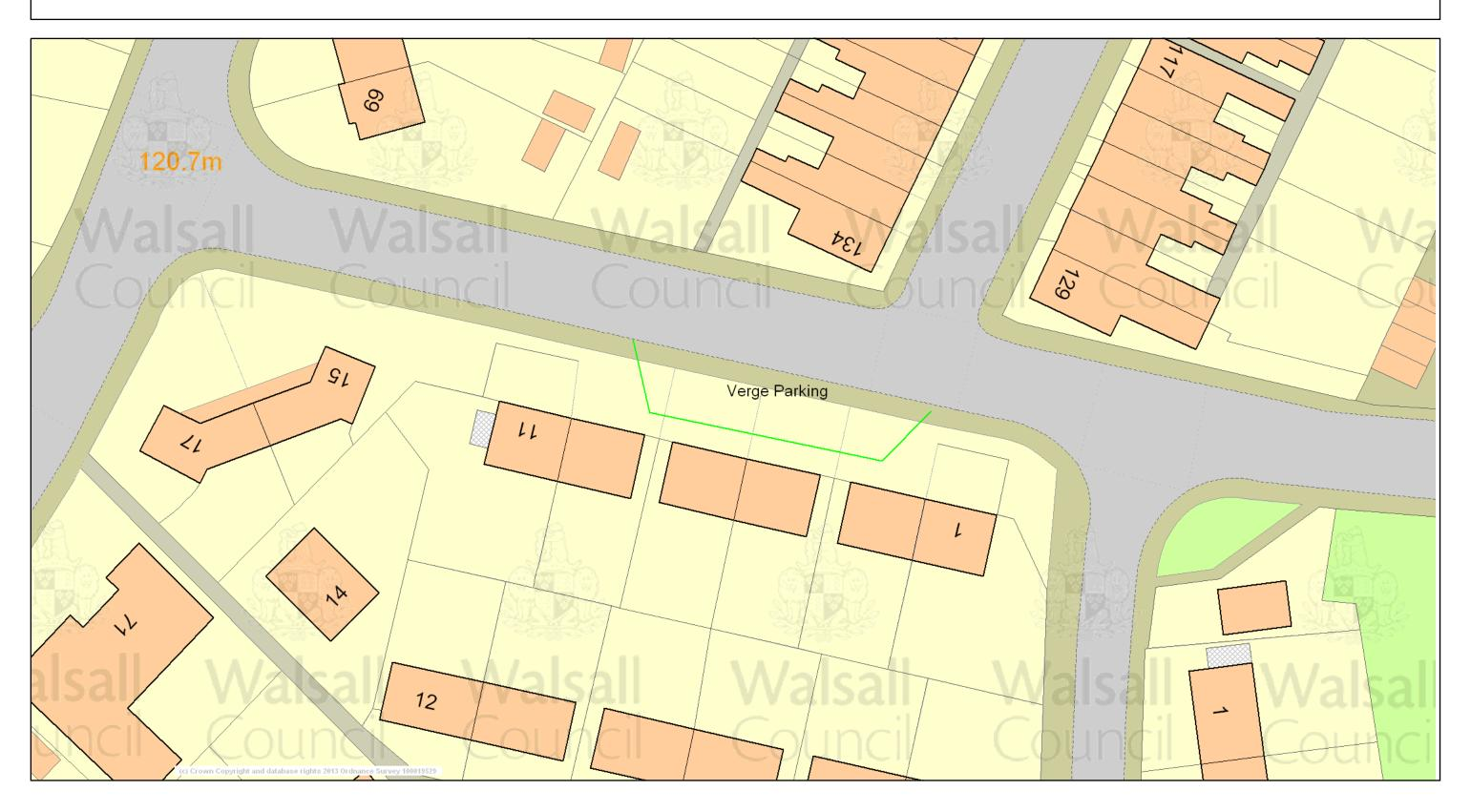




Date 10/11/2013

Reproduced from the Ordnance Survey mapping with the permission of the Controller of Her Majesty's Stationery Office.
(c) Crown Copyright and database rights 2011 Ordnance Survey 100019529

Centre = 399660 E 297135 N





Date 10/11/2013

Reproduced from the Ordnance Survey mapping with the permission of the Controller of Her Majesty's Stationery Office.
(c) Crown Copyright and database rights 2011 Ordnance Survey 100019529

Centre = 399649 E 297135 N